



United Nations International Centre for Educational, Scientific and Water Hazard and Risk Manageme Cultural Organization under the auspices of UNESCO

International Centre for Water Hazard and Risk Management

**ICHARM** 

Public Works Research Institute, National Research and Development

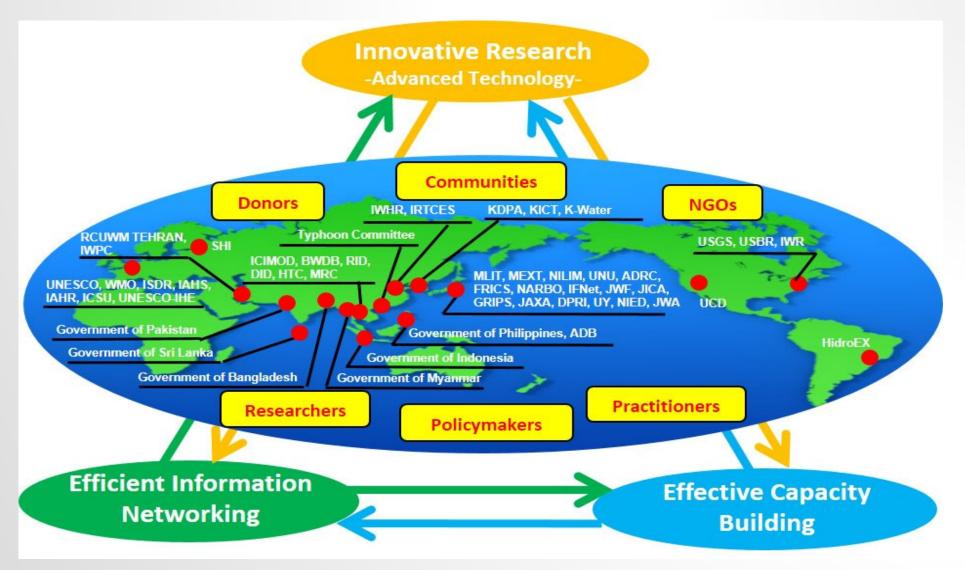
Agency, Japan

# Platforms on Water Resilience and Disasters for Social Sustainability

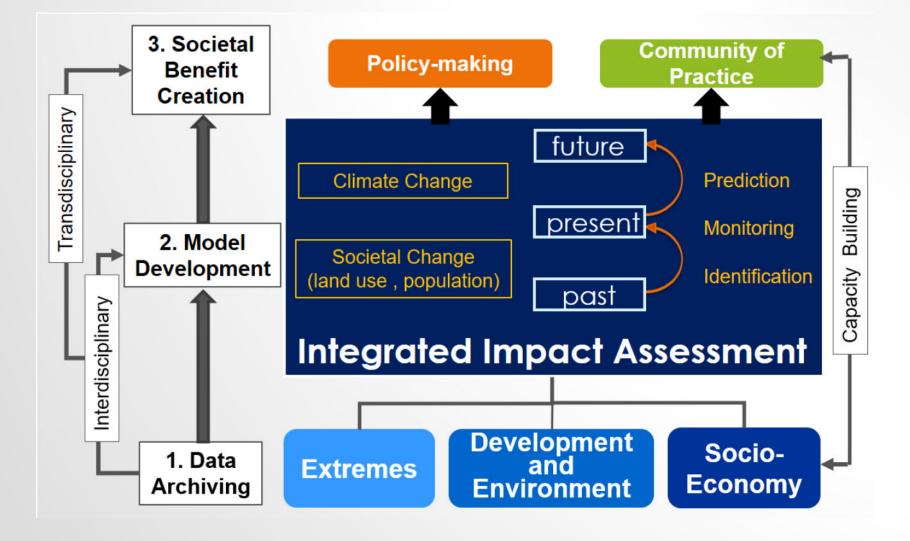
#### Noriyuki MORI

Deputy Director of International Centre for Water Hazard and Risk Management (ICHARM) Japan under the auspices of UNESCO

#### **Three Pillars of ICHARM Activities**



### **PLATFORM FUNCTIONS**



# Platform on Water Resilience and Disasters

Pakistan - Indus River Basin

#### Sri Lanka

Kalu River Basin
Kelani River Basin
Malvathu River Basin

Myanmar - Bago River Basin - Sittaung River Basin

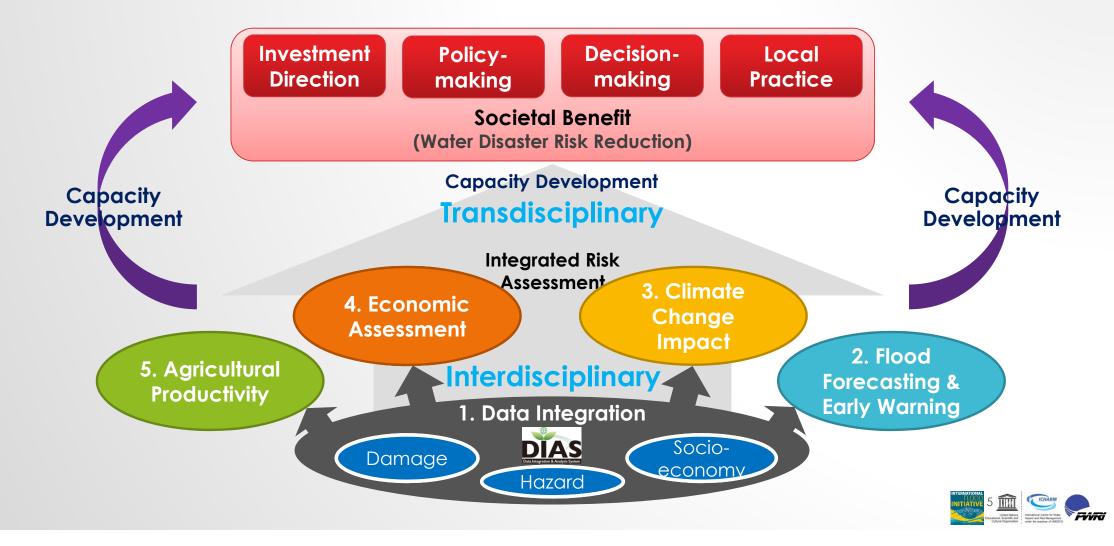


Philippine - Pampanga River Basin - Davao River Basin

Indonesia Bengawan Solo River Basin

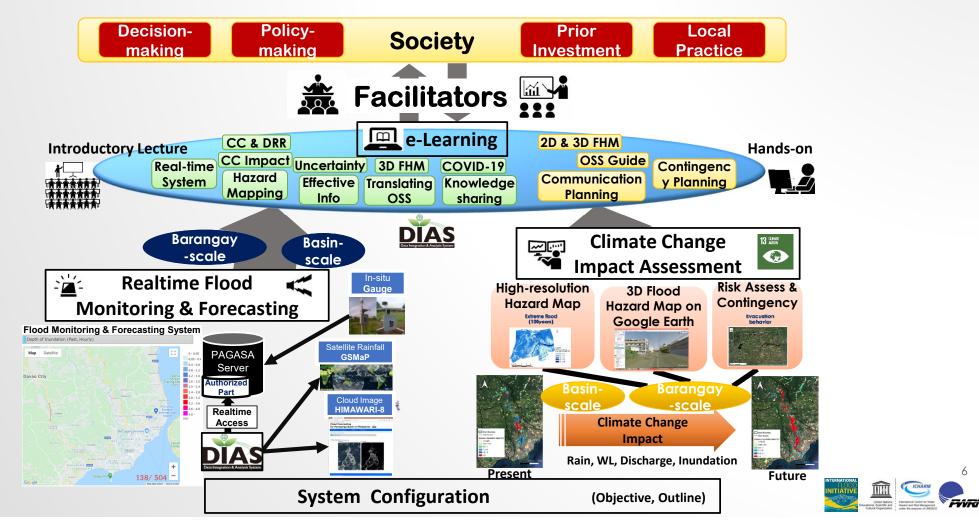
Data SIO, NOAA, U.S. Navy, NGA, GEBCC

# **SCOPE OF PLATFORM**



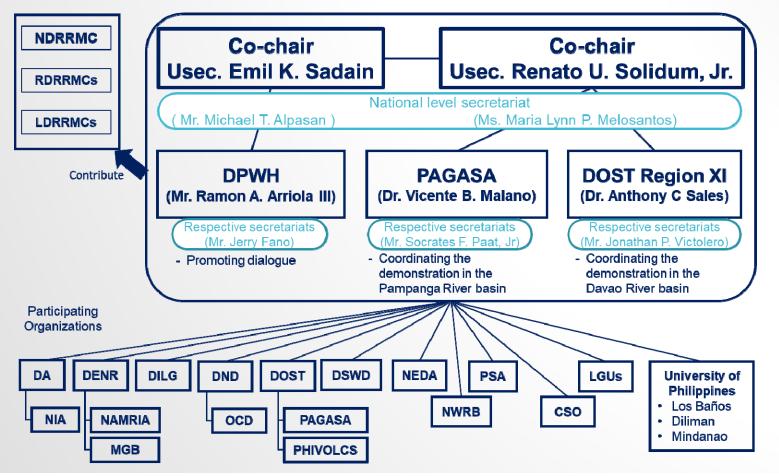
### **CONSILIENCE AND FACILITATORS**

Online Synthesis System for Sustainability and Resilience (OSS-SR) in Davao City, Philippines



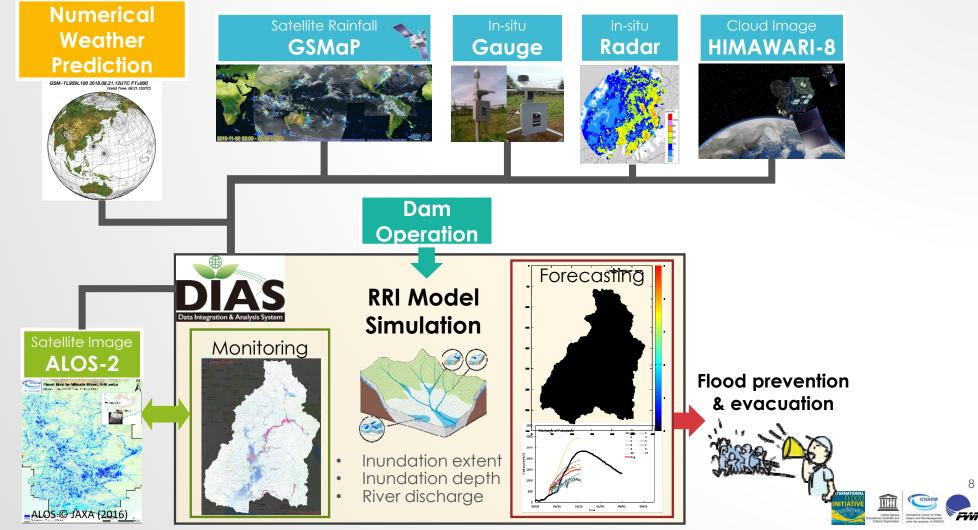
### **PLATFORM IN THE PHILIPPINES**

#### **Institutional Structure**



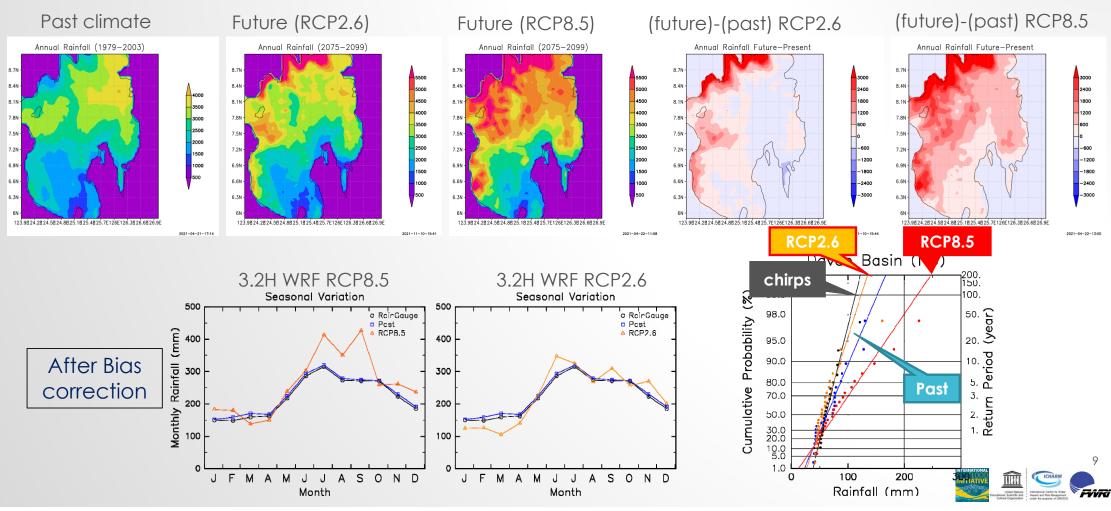


### **CONCEPT OF FLOOD FORECASTING & EARLY WARNING**

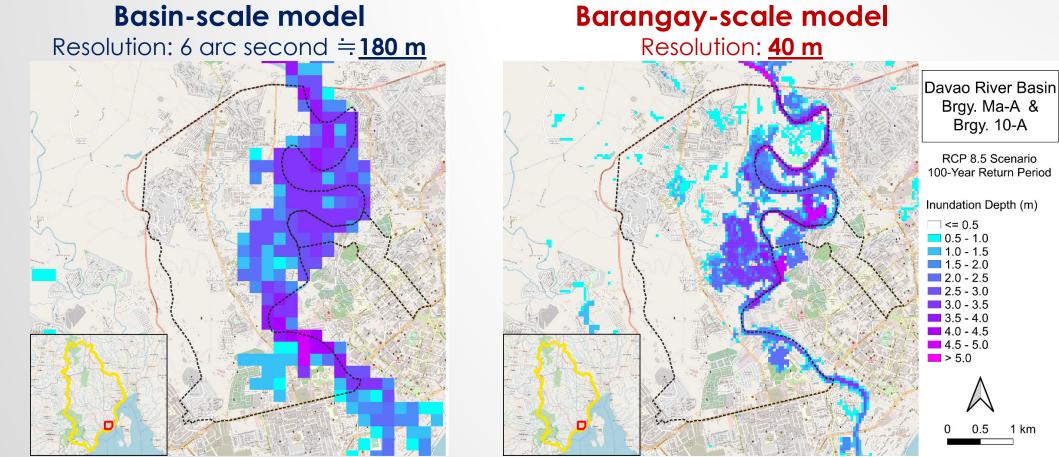


### DAVAO OSS-SR: CLIMATE CHANGE IMPACT

#### **Annual rainfall**



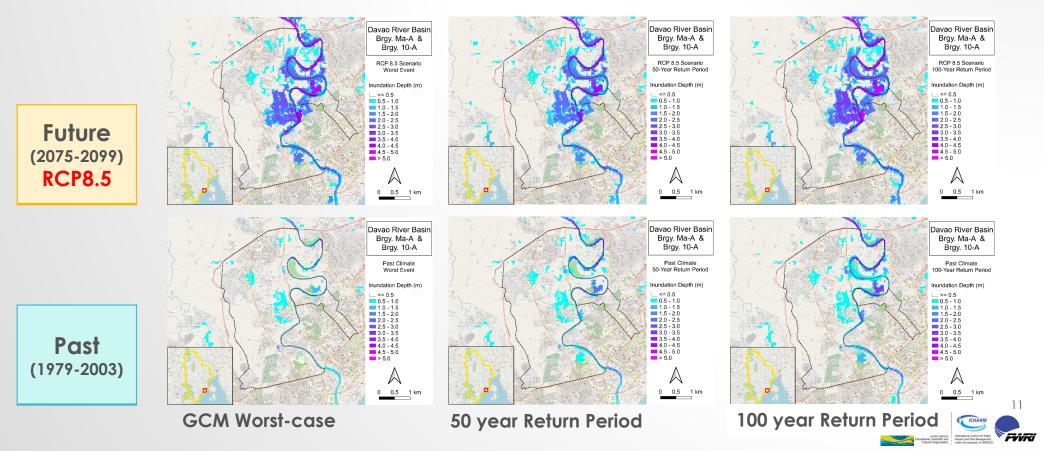
### DAVAO OSS-SR: MODELING APPROACH

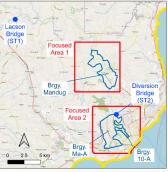




## **RESEARCH: CLIMATE CHANGE IMPACT**

#### Climate Change Impact Assessment



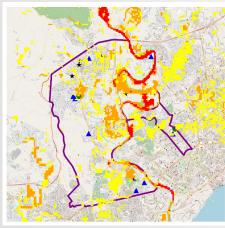


### DAVAO OSS-SR: **DELIVERABLES OF TRAINING**

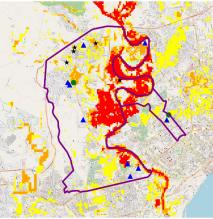
Past 100years S Google Earth Pro

File Edit View Tools Add Hel

#### **Present climate**



#### **Future climate**



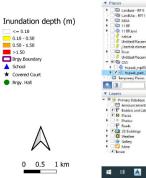
Inundation Hazard Map Brgys. Ma-A and 10-A

Inundation Hazard Map Brgys. Ma-a and 10-A

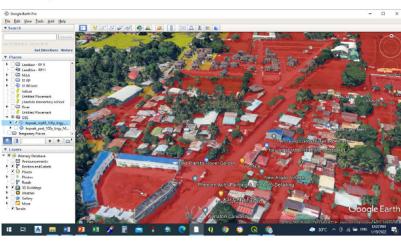
> Inundation depth (m) <= 0.10 0.50 - 1.50 Brgy.Boundar A School Covered Cour

> > 0 0.5 1 km

<= 0.10 0.10 - 0.50 0.50 - 1.50 Brgy.Boundary A School \* Covered Court Brgy. Hall



#### RCP85 100 years



#### Inundation depth with their houses



– 🗆 ×

#### Birds-eye view hazard map



#### **Discussion among participants**

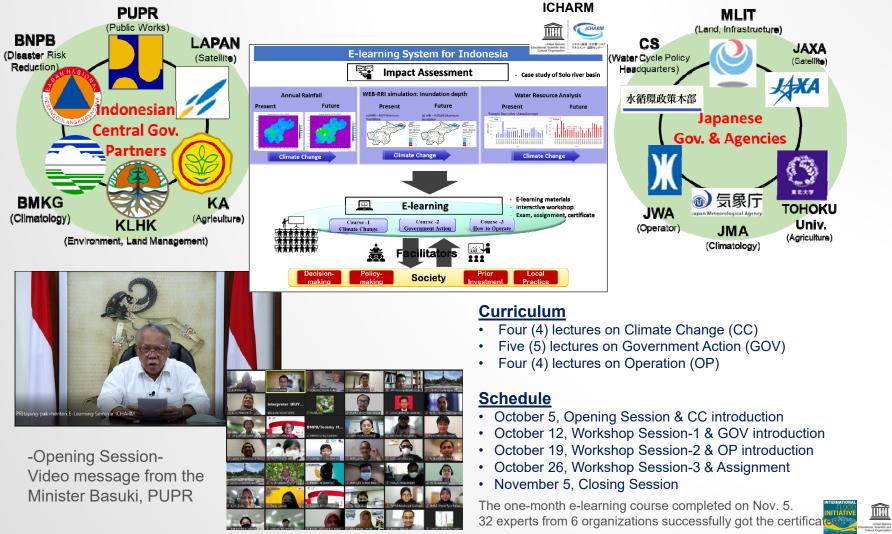




12

# **E-LEARNING & WORKSHOPS IN INDONESIA**

 In order to strengthening disaster resilience and achieving sustainable development under climate change in Indonesia, ICHARM with Japanese government agencies implemented e-learning & workshops.



# THANK YOU SO MUCH FOR YOUR KIND ATTENTIONS!

Davao City, Philippines, 2019