



Dynamical Downscaling of Climate Projection Data

Akihiko Murata

Meteorological Research Institute / Japan Meteorological Agency

Aug 28, 2023



Contents

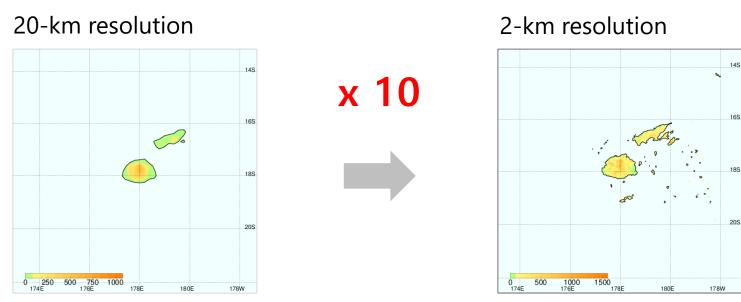
- Overview of dynamical downscaling
- Practical examples of dynamical downscaling
 - Analyses for present climate
 - Analyses for future climate
- Research program: SENTAN

1. Overview of dynamical downscaling

What is downscaling?

Purpose

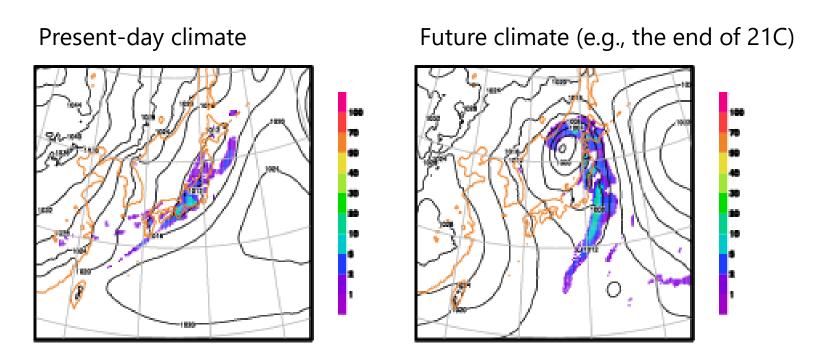
To project future climate on regional and local scales



- Two types
 - Statistical downscaling: Based on statistical knowledge
 - Dynamical downscaling: Based on numerical simulations

Regional Climate Model (RCM)

- Similar to numerical prediction model for weather forecast
- But for regional- and local-scale climate (not weather)



Experimental design

Numerical Model:

NonHydrostatic Regional Climate Model (NHRCM; Sasaki et al. 2008), based on Japan Meteorological Agency NonHydrostatic Model (JMA-NHM; Saito et al. 2006)

Present climate

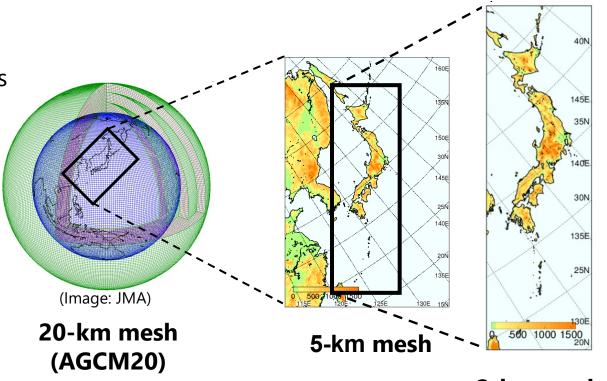
Integration period: 20 years Sep 1980 – Aug 2000 (1-year time slice: Sep – next Aug)

Future climate

Integration period: 20 years Sep 2076 – Aug 2096 (1-year time slice: Sep – next Aug)

Scenario: RCP8.5

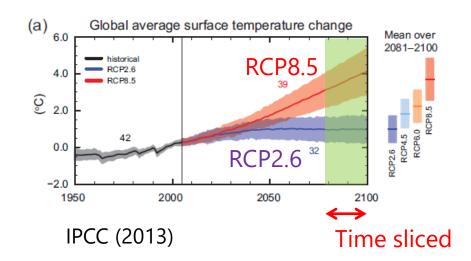
SST: Change + Trend + Variability Ensemble of boundary conditions (4 members)



2-km mesh (convection permitting)

Downscaling methods

- Scenario in terms of greenhouse gases
 - Shared Socioeconomic Pathways (SSP)
 - Representative Concentration Pathways (RCP)
- Time sliced
 - e.g., Around the end of this century: 2080-2100
- Using high-speed supercomputer
 - e.g., Earth Simulator



Earth Simulator



http://www.jamstec.go.jp/es/jp/output/gallery/images/es3/org/002.jpg

2. Practical examples of dynamical downscaling

- 2-1 Analyses for present climate
- 2-2 Analyses for future climate

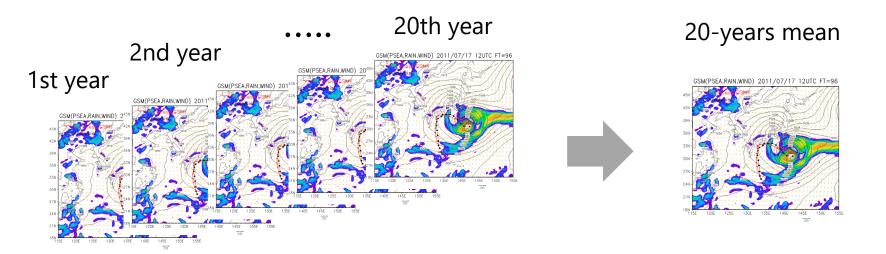
2-1 Analyses for present climate

Remarks:

- Climate simulation is different from weather forecast
- In general, date in climate simulations does not represent real date, month, and year
- Not possible to compare model and observed results for specific date, month, and year
- Calculation of long-term mean
 - 20 years (30 years) or so
 - Compare model climate with observed one
 - Both 20-years mean
- Therefore, calculate long-term mean first

Calculation of monthly, seasonal, and annual mean

(20-years mean of) Monthly mean



- Similarly ...
- (20-years mean) of Seasonal mean
 - DJF, MAM, JJA, SON, and so on
- (20-years mean of) Annual mean

Validate simulated mean values

- Using observational data
- For example: Station data

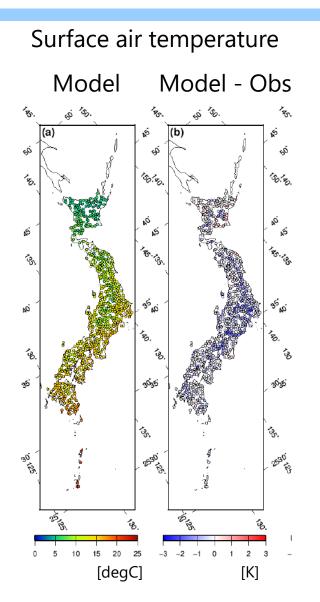


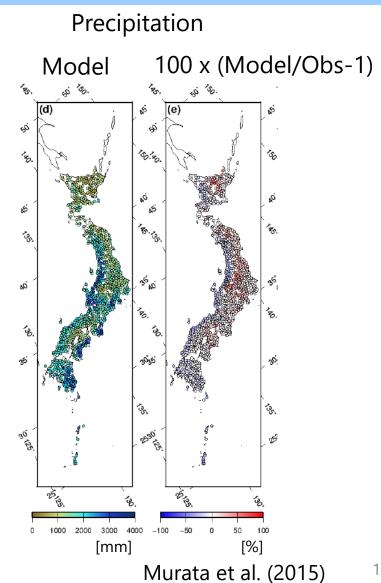




- Modeled values for comparison
 - At the grid point nearest to an observational point
- Bias, RMSE, and Correlation

Difference between model and observational results



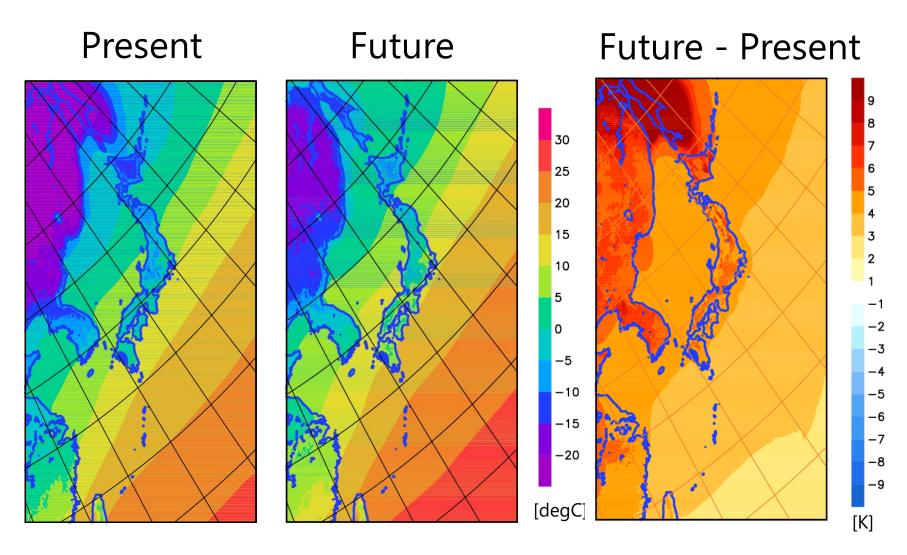


2-2 Analyses for future climate

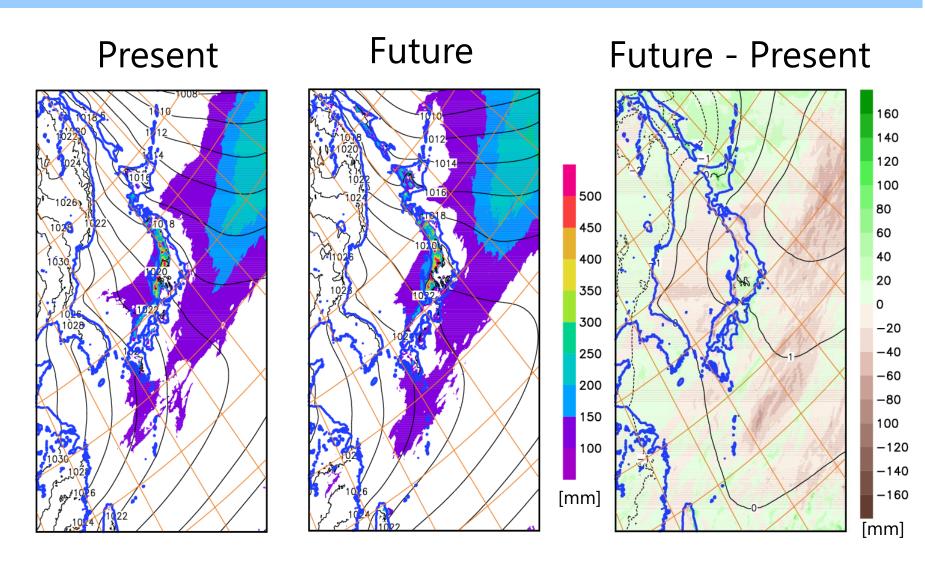
Remarks:

- Climate simulation is different from weather forecast
- In general, date in climate simulations does not represent real date, month, and year
- Not possible to compare model results (present and future) for specific date, month, and year
- Calculation of long-term mean
 - 20 years (30 years) or so
 - Compare model future climate with present one
 - Both 20-years mean
- Therefore, calculate long-term mean first

Difference between future and present surface air temperature



Difference between future and present precipitation



3. Research program: SENTAN

Special scientific programs

- Sponsored by Ministry of Education, Culture, Sports, Science and Technology (MEXT), Japan
 - KYOUSEI project (FY2002-2006)
 - KAKUSHIN program (FY2007-2011)
 - SOUSEI program (FY2012-2016)
 - ■TOUGOU program (FY2017-2021)
 - ■SENTAN program (FY2022-2026)











MEXT

MINISTRY OF EDUCATION,

CULTURE, SPORTS,

CE AND TECHNOLOGY-JAPAN

SENTAN program web

https://www.jamstec.go.jp/sentan/eng/

Area Theme 3

Increasing the sophistication of climate change projections around Japan

Japan Meteorological Business Support Center (JMBSC)

Area Representative

Izuru Takayabu

Principal Investigator, Japan Meteorological Business Support Center

Area subjects

- Development of projection system and analysis of mechanism for climate change around Japan
- Creating climate change projection information and elucidating extreme event mechanisms for promoting regional and basin scale adaptation measures
- Creation of high-accuracy climate projection datasets for vulnerable regions in the world

Promotion of projection

· products use and user communication

Participating organizations

Hokkaido University, Tohoku University, JAMSTEC, Nagoya University



Creation of high-accuracy climate projection datasets for vulnerable regions in the world

Research themes

Advancing international collaboration through the application of a high-performing climate model over many countries in the Asia-Pacific region

Climate change projection in areas vulnerable to global warming

International comparison of climate change projection experiment results due to global warming

- Collaborative research with CORDEX-SEA participants
- Global warming projection support in vulnerable areas
- Human resource development in developing countries
- Evaluation of future water resource availability
- Cooperation with other projects



- Participation in High-Res-MIP
- Participation in CORDEX-EA
- Comparison of experiment results with other countries



- Enhancement of presence in Japanese climate models
- Improve accuracy of global warming projection near Japan

Cooperation between projects

Model Development Improvement of reproducibility of regional climate models in tropical and subtropical regions

Climate Scenarios Application of climate scenario development system in overseas




DDS conducted under the framework of the programs

High-resolution RCM simulations have been performed for CORDEX-SEA using RCM called NHRCM

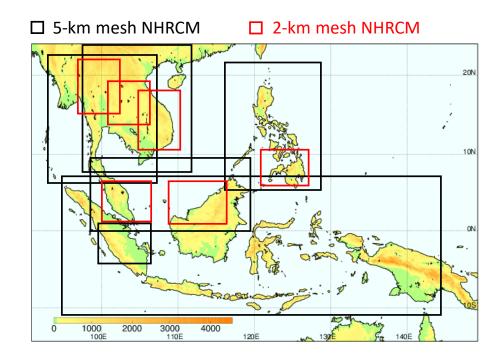
Schedules for invited researches

2. Research collaboration

The MRI has invited researchers from the collaborating countries to the MRI in Tsukuba, Japan, for two months to implement custom downscaling technology with a super computer for each region and to adjust the NHRCM program (source code) to improve reproductivity of local climate conditions. Thus far, meteorology/climatology or environment researchers with knowledge of LINUX, Fortran, and meteorological/climatological dynamics have participated in the joint study. This research collaboration has been supported by the Ministry of Land Infrastructure Transport and Tourism (MILT), Japan Society for the Promotion Science (JSPS), Program for Risk Information on Climate Change, and Integrated Research Program for Advancing Climate Models operated by the Ministry of Education, Culture, Sports, Science and Technology, Japan (MEXT). A schedule of joint study is indicated in Figure 3, and relevant organizations are shown in Figure 4.



Model domains



Studies for each country

- Arpornrat, T., S. Ratjiranukool, P. Ratjiranukool, and H. Sasaki, 2018: Evaluation of southwest monsoon change over Thailand by high-resolution regional climate model under high RCP emission scenario, J. Phys.: Conf. Ser., 1144, 012112.
- Cruz, F. T., H. Sasaki, and G. T. Narisma, 2016: Assessing the sensitivity of the Non-Hydrostatic Regional Climate Model to boundary conditions and convective schemes over the Philippines. J. Meteor. Soc. Japan, 94, 165–179.
- Cruz, F. T, and H. Sasaki, 2017: Simulation of present climate over Southeast Asia using the Non-Hydrostatic Regional Climate Model. SOLA, 13, 13–18.
- Jamaluddin, A. F., F. Tangang, J. X. Chung, L. Juneng, H. Sasaki, and I. Takayabu, 2018: Investigating the mechanisms of diurnal rainfall variability over Peninsular Malaysia using the non-hydrostatic regional climate model. Meteor. Atmos. Phys., 130, 6, 611–633.
- Kieu-Thi, X., H. V. U.-Thanh, T. Nguyen-Minh, D. Le, L. Nguyen-Minh, I. Takayabu, H.Sasaki, and A. Kitoh, 2016: Rainfall and tropical cyclone activity over Vietnam simulated and projected by the Non-Hydrostatic Regional Climate Model NHRCM. J. Meteor. Soc. Japan, 94A, 135–150.
- Ngai, S. T., H. Sasaki, A. Murata, M. Nosaka, J. X. Chung, L. Juneng, Supari, E. Salimun, and F. Tangang, 2020: Extreme rainfall projections for Malaysia at the end of 21st century using the high resolution non-hydrostatic regional climate model (NHRCM), SOLA, 16, 132–139.
- Mau, N. D., N. M. Truong, H. Sasaki, and I. Takayabu, 2017: Rainfall projection for seasonal rainfall over Vietnam by the end of 21st century under RCP8.5 scenario by the NHRCM model. Vietnam Journal of Hydrometeorology, pp 7–13.
- Mau, N. D., H. Sasaki, and I. Takayabu, 2018: A study of seasonal rainfall in Vietnam at the end of 21st century according to the Non-Hydrostatic Regional Climate Model, Vietnam Journal of Science, Technology and Engineering, 60, 3, 89–96.

Summary



- Our activity at Meteorological Research Institute (MRI) for inviting researchers from Southeast Asian countries to Japan is explained
 - Dynamical downscaling for their countries using a nonhydrostatic RCM, called NHRCM, has been conducted
 - High-speed computer system, called the Earth Simulator, can be used
- This activity continues in the present scientific program, called SENTAN program